

Republic of Kazakhstan



Capital Astana

Largest city Almaty

Government Presidential Republic

Area 2,724,900 km2 (9th)

Population 16,600,000

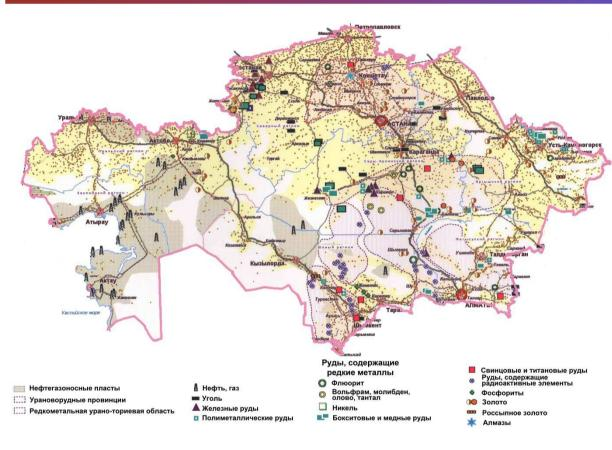
Density 5,94 km²

Neighbouring states:

Russia, China, Kyrgyzstan, Uzbekistan, Turkmenistan

Also borders on a significant part of the Caspian Sea

Republic of Kazakhstan



Kazakhstan has an abundant supply of accessible mineral and fossil fuel resources, the second largest uranium, chronium, lead and zinc reserves, the third largest manganese reserves, the fifth largest copper reserves, and ranks in the top ten for coal, iron, and gold. The Kazakh plain, with an area of around 804,500 square kilometres (310,600 sq mi), occupies onethird of the country and is the world's largest dry steppe region.

The climate is continental, with warm summers and colder winters.

Kazakhstan is divided into 14 provinces. The provinces are subdivided into districts.

Kazakhstan has the 11th largest proven reserves of both oil and natural gas.

Astana city: general information



The bank of the river Ishim at the night

Area 722 km²

Population 708, 794

The capital was officially moved from Almaty on December 10, 1997. The new name, Astana, was bestowed in 1998.

Government officials cited several problems with keeping the capital in Almaty, such as the city's risk of seismic activity, insufficient room for expansion, and proximity to international borders.

Moving the capital to this area may have been an attempt to anchor it more closely with the rest of the country

Astana city: economy




Ministry of Finance of the Republic of Kazakhstan

Politics and government are the main economic activities in the capital, which also forms a Special Economic Zone. Since the move, Astana has seen one of the world's greatest building projects, as oil money has been spent on government buildings, a massive home for the president, a mosque, and numerous parks and monuments. The project is designed to make the town the centre of not only Kazakhstan, but all of Central Asia

Working out the conceptual development scenarios of productive forces, social and economic bases of planning organization of the territory



Development scenarios







Operated scenario

Inertial scenario

tendencies of the regional development with preservation

preservation of operating of available tendencies

realization of state active regional policy by using modern spatial planning instruments

The purpose
of the development
of the General
Scheme is an
improvement of
quality of people's
life, sustainable
development of
Kazakhstan

The General Scheme of the organization of the territory of the Republic of Kazakhstan

is a planning project containing tong-term vision of territorial development and rational organization of the territory of the Republic of Kazakhstan. It takes into account regional and world processes, the role of the regions in social and economic development of the country.

TASKS

Maintenance of state regulation of the system of population settling down and distribution of industrial forces

Establishment of the status, appointment and character of the use of territories taking into account the administrative and territorial division of the Republic of Kazakhstan

Coordination of interregional and interbranch state interests under the programs of social and economic development

The structure of the General Scheme

Major principles of population settling down and distribution of industrial forces in accordance with positions of strategic and economic planning

Substantive provisions of rational management of environmental and economic activities, development of industrial, transport, engineering, social and recreational infrastructure of republican level

General Scheme's key sections

Basic measures on improvement of ecological conditions in regions, preservation of territories with minerals, valuable landscape and objects of historical and cultural heritage

Definition of vectors of planning development of the territory and regions

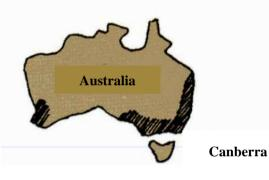


The analysis of world experience of strategic spatial organization

Internal features of the organization of the territory of Kazakhstan, influencing the choice of further development direction

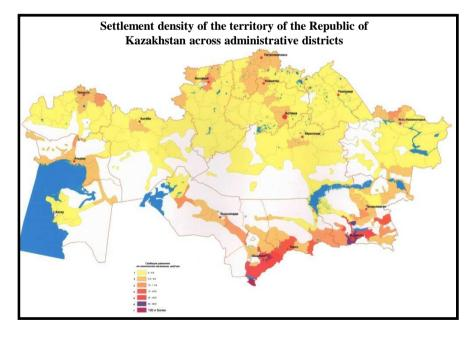


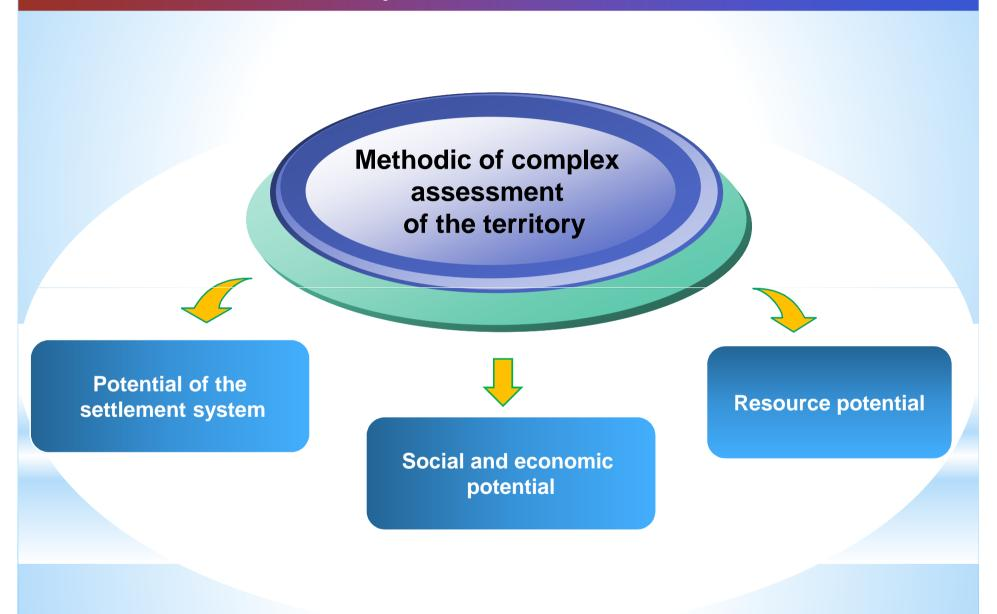
Urban reclamation of the territories of certain countries

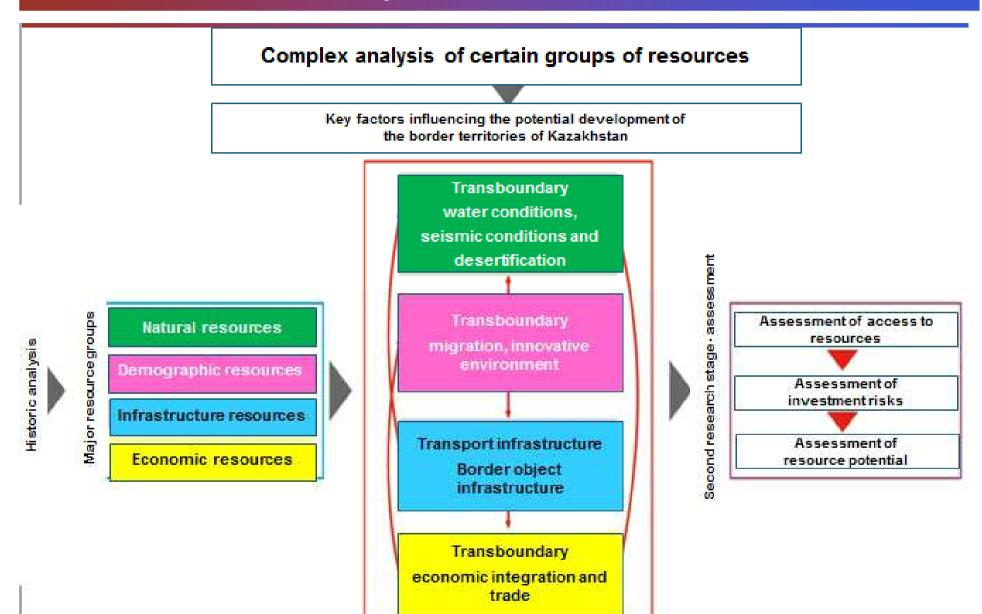




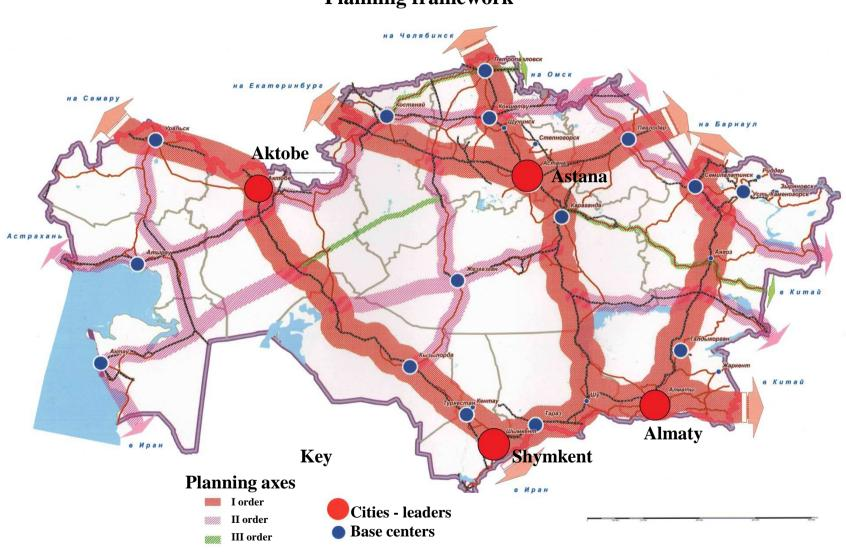
Astana







Planning framework



Analytical system of the General Scheme

Analytical system «General scheme of the organization of the territory of the Republic of Kazakhstan» (version 01)



Monitoring of current situation



Complex development analysis of territories



Planning decisions modeling (scenario analyses)

Analytical system of the General Scheme



The system of settlements



Monitoring of settlement system

Natural and climatic conditions

Allocation of mineral and raw resources

Land resources

Ecological situation

Industry

Agriculture

Recreational resources

Engineering infrastructure

Social infrastructure

Labour, demography and quality of life

CONCLUSION

Offered development variants of strengthening of the border territories and growth-poles can become one of the vectors of the organization of the territory of Kazakhstan

Sustainable and rational organization and development of the territory should become basic principles at the definition of development vector of the country

The General Scheme of the organization of the territory of the Republic of Kazakhstan

Planning development stage of the General Scheme on formation of variants of the organization of territory of Kazakhstan will be undertaken in 2012 Massive work needs to be undertaken on a way to achievement of effective organization of territory of the country, sustainable development of the entire Kazakhstan.

